

Journal of Structural Geology 27 (2005) 1505-1512



www.elsevier.com/locate/jsg

The San Andreas and Walker Lane fault systems, western North America: transpression, transtension, cumulative slip and the structural evolution of a major transform plate boundary

Steven G. Wesnousky

Center for Neotectonic Studies, University of Nevada, Reno, NV 89557, USA

Received 5 April 2004; received in revised form 4 January 2005; accepted 17 January 2005 Available online 9 June 2005

Abstract

Relative right-lateral Pacific–North American transform motion across the western US is largely taken up by the San Andreas and Walker Lane fault systems. Cumulative lateral displacement on active strands of the San Andreas system is 3–4 or more times greater than across faults of the Walker Lane. The San Andreas system is transpressional while the Walker Lane system is transtensional. The relatively more complex, discontinuous and broader system of faults composing the Walker Lane system is attributed to lower cumulative slip and an attendant extensional component of motion. Greater slip accompanied by a small component of contraction has yielded the simpler, more continuous and generally throughgoing set of faults that comprise the San Andreas system. With respect to the contrasting amounts of cumulative slip, the San Andreas is at a more mature stage of structural development than the Walker Lane. Despite differences in gross patterns of faulting, the systems also share similarities in deformation style. Slip along each is locally accommodated by clockwise rotation of crustal blocks that has produced structural basins and oblique components of slip are commonly partitioned into subparallel strike-slip and dip-slip faults.

© 2005 Elsevier Ltd. All rights reserved.

Keywords: San Andreas; Walker Lane; Neotectonics; Plate tectonics

1. Introduction

Pacific–North American relative plate motion is distributed on faults across the western United States (Fig. 1) (e.g. Minster and Jordan, 1987; Bennett et al., 2003). Fault displacement along the northwest-striking San Andreas system takes up the major portion of motion. Most of the remaining transform motion occurs on a similarly trending zone of faults that strikes through the Mojave Desert and bounds the east flank of the Sierra Nevada (Sauber et al., 1986; Dokka and Travis, 1990b; Dixon et al., 1995; Thatcher et al., 1999; Bennett et al., 2003). The zone of faults, all or in part, has been previously referred to as the Walker Lane (Locke et al., 1940), the Walker Line (Billingsley and Locke, 1941), the Walker Belt (Stewart, 1980), the Walker Lane Belt (Carr, 1984) and the Eastern California Shear Zone (Dokka and Travis, 1990b). The earliest accounts of strike-slip faulting east of the Sierra Nevada includes Gianella and Callaghan's (1934) description of the 1932 Cedar Mountain earthquake and the mapping of Ferguson and Muller (1949) and Nielsen (1965). I use the terms Walker Lane and Eastern California Shear Zone as shown in Fig. 2 to group and label faults for the following discussion. The San Andreas and Walker Lane fault systems accommodate primarily right-lateral strikeslip parallel to the plate boundary but display distinctly different patterns of faulting. The San Andreas system is composed of relatively smooth, curvilinear and anastomosing fault traces. The Walker Lane is marked by a generally broader and discontinuous set of strike-slip faults. I first consider observations bearing on both the history of slip and geodetic constraints on the relative motion across each of the fault systems. The observations are then the basis to suggest that marked differences in the style of deformation observed along the two fault systems provides a picture of two major strike-slip systems at different stages of structural evolution and that the Walker Lane is a zone of transtension

E-mail address: stevew@seismo.unr.edu.

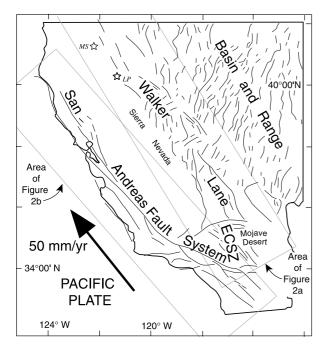


Fig. 1. Generalized fault map of western United States. Pacific–North American relative plate motion vector (50 mm/year at N50°W) from DeMets and Dixon (1999). The majority of transform motion is taken up within the Walker Lane, Eastern California Shear Zone (ECSZ) and along the San Andreas fault system. Areas outlined by boxes are shown in greater detail in Fig. 2. Mount Shasta (MS) and Lassen Peak (LP) denoted by stars.

while the San Andreas is one of transpression. I also point to deformation characteristics that are shared or universal to both fault systems.

2. History of slip

2.1. Overview

Deformation across the western United States is attributed primarily to right-lateral transform motion that links plate boundary triple junctions near Cape Mendocino and the Gulf of California (e.g. Atwater, 1970, 1989; Bennett et al., 2003). Interpretation of seafloor magnetic lineations indicates approximately 1100-1500 km of transform motion since inception of the transform \sim 28–30 Ma (e.g. Stock and Molnar, 1988). A major portion of the plate motion has been taken up along faults of the San Andreas system. The remainder has been taken up by a broad zone of shear east of the San Andreas system which encompasses the Walker Lane and also transform faulting offshore of California (Garfunkel, 1973; Howell, 1976; Beck, 1986; Atwater, 1989). Only about one-half to one-third of the estimated total transform motion is attributed to displacement on currently active strands of the San Andreas and Walker Lane fault systems (Powell et al., 1993).

2.2. San Andreas

Measures of cumulative right-slip of basement terranes range from about 300 to 450 km along the southern and northern reaches of the San Andreas fault system, respectively (e.g. Dillon and Ehlig, 1993; James et al., 1993). Most of that displacement has occurred along the San Andreas fault proper. Lesser, albeit significant, amounts are reported for a few of the subsidiary strands as well. Rightslip offset across the San Jacinto fault is ~ 25 km (Sharp, 1967). Estimates of total right-slip along the Whittier-Elsinore fault vary from about 10 to 40 km (Lamar, 1961; Sage, 1973; Weber, 1977; Mueller, 1984; Lamar and Rockwell, 1986). Total right-lateral displacement estimates along the Newport–Inglewood fault range from <1 km to a maximum of 10 km (Barrows, 1974). Estimates of cumulative offset along secondary strands of the northern San Andreas fault system are apparently limited to a single estimate of 24 km right-slip along the Calaveras fault zone (Kintzer et al., 1977).

2.3. Walker Lane

The Eastern California Shear Zone in the Mojave Desert is composed of a set of subparallel, northwest-striking fault strands (Figs. 1 and 2). Each shows high-angle dip, right slip and anastomosing and en échelon segments. Dokka (1983) and Dokka and Travis (1990a) report right lateral offset of Miocene terrane across the zone of 65–80 km.

The southern Walker Lane extends northward from the Garlock fault and includes the northwest-striking Owens Valley fault, the Panamint Valley-Hunter Mountain-Saline Valley fault system, and the Death Valley-Furnace Creek-Fish Lake Valley fault system. Estimates of total right-slip on the Furnace Creek-Fish Lake Valley fault zone range from about 40 to 100 km based on offsets of various stratigraphic and geochemical markers and isopach trends (Stewart, 1988). Reheis and Sawyer (1997) favor a value of 40-50 km arising from McKee's (1968) observation of an offset Jurassic quartz monzonite in northern Death Valley. Paleozoic rocks are right-laterally offset 16-19 km along the State Line fault to the east (Stewart, 1988). Right-lateral displacement on the Hunter Mountain fault is on the order of 8-10 km (Burchfiel et al., 1987). Net right slip on the Owens Valley fault system has been considered to be no more than a few kilometers (Moore and Hopson, 1961; Ross, 1962) though Beanland and Clark (1994) argue that 10-20 km of right slip is permissive. The more recent work of Kylander-Clark et al. (in press) and Bartley et al. (submitted) favors 65 ± 5 km of right slip across Owens Valley since 83.5 Ma, but points to regional relationships to interpret that most of the displacement took place in latest Cretaceous-early Tertiary, prior to development of the San Andreas transform fault system. Thus, cumulative net right-slip across the southern Walker Lane since inception of the San Andreas

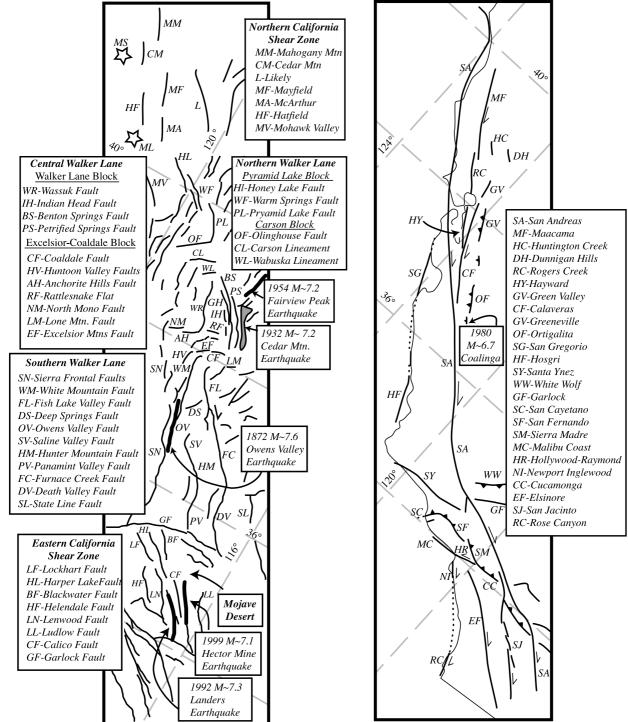


Fig. 2. Active faults of the Walker Lane (left) and San Andreas (right) fault systems. Historical earthquake surface ruptures are also annotated and shown by bold lines. Mount Shasta (MS) and Mount Lassen (ML) denoted by stars.

appears to be no more than \sim 150 km and likely closer to 75–85 km.

The Central Walker Lane includes faults of the Excelsior–Coaldale and the Walker Lake blocks originally defined by Stewart (1988). The active left-lateral faults of the Excelsior–Coaldale block strike east, record late

Quaternary displacement, and form a right step between northwest-striking strike-slip faults to the south and north, respectively (e.g. dePolo, 1993; Oldow et al., 1994; Wesnousky, 2005). Offset Tertiary tuffs and lavas and older granites and volcaniclastic rocks are interpreted to indicate that the northwest-striking strike-slip faults of the Walker Lane block have taken up 48–60 km of right-lateral strike-slip (Ekren et al., 1980; Ekren and Byers, 1984).

Evidence bearing on the history of slip to the north within the northern Walker Lane and northern California shear zone is minimal to absent. The northern Walker Lane includes the Carson and Pyramid Lake blocks of Stewart (1988). Similar to the region of the Excelsior–Coaldale Block, the Carson Block is characterized by zones of easttrending left-lateral faults and lineaments (Rogers, 1975; Stewart, 1988). The Pyramid Lake Block is distinguished by a left-stepping set of northwest-trending active right-lateral strike-slip faults. Cumulative offset measurement is limited to the conjecture of Bonham (1969) and recent work of Faulds et al. (2003) that paleovalleys and Cenozoic tuffs are displaced right-laterally about 25–32 km across the zone (Stewart, 1988). I am aware of no estimates of cumulative slip across the northern California shear zone.

3. Plate tectonic and geodetic considerations

Analysis of GPS and plate kinematic data by DeMets and Dixon (1999) places the pole of Pacific-North American plate motion at 50.5°N, 248.2°E with angular velocity of 0.776 My⁻¹. The Pacific–North American plate vector derived from the pole is 50 mm/year at 323° evaluated 37°N latitude and 121.75°W longitude along the central San Andreas fault (Fig. 3, upper). Bennett et al.'s (2003) recent study provides the most complete picture of how the displacement field is distributed across the western United States. They and Dixon et al. (2000) conclude that the interior region of the Sierra Nevada is acceptably described as a rigid microblock that translates ~ 12 mm/year oriented 313° with respect to the Colorado Plateau and stable North America. Bennett et al. (2003) further conclude that the 12 mm/year Sierra-Nevada vector may be divided into two components. The first of these, primarily reflecting extension across the eastern Great Basin, is 2.8 mm/year at 276° (Fig. 3, lower). The second includes deformation localized within the Walker Lane and western Great Basin and is 9.3 mm/year at 323°. When decomposing this latter vector into components parallel and perpendicular to the average 30° trend of the Walker Lane, the result shows a small component of extension, oriented perpendicular to the main trend of the Walker Lane (Fig. 3, lower), a result also inherent in the recent discussion of Unruh et al. (2003). The difference vector between the Pacific-North American and Sierra-Nevada vectors may be similarly decomposed into the San Andreas fault-parallel and perpendicular components. The decomposition shows that the fault-parallel motion of 37 mm/year is accompanied by a small component of fault perpendicular shortening (Fig. 3, upper). In sum, observations indicate the primarily strikeslip fault systems of the Walker Lane and San Andreas are transtensional and transpressional in character, respectively.

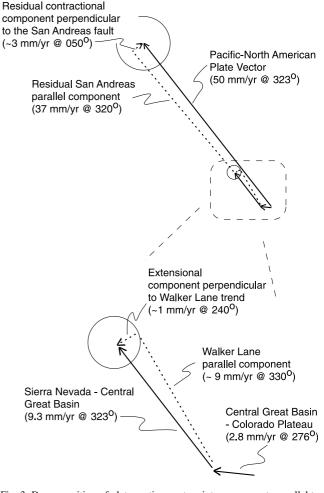


Fig. 3. Decomposition of plate motion vectors into components parallel to the average strike of the Walker Lane and Central San Andreas faults predicts fault perpendicular components of extension and contraction along the Walker Lane and San Andreas, respectively. Figure modified from Bennett et al. (2003). See text for discussion.

4. Discussion

The general pattern of faulting along the San Andreas fault system is dominated by the relatively smooth and continuous trace of the San Andreas fault. Other subsidiary strike-slip strands such as the San Jacinto and Hayward-Maacama fault systems are essentially interconnected, branching-off at small angles to the San Andreas fault. In contrast, there exists no single throughgoing strand along the Walker Lane. Northwest-trending right-lateral strikeslip faults that define the shear zone are discontinuous and interrupted by zones of east-trending left-lateral faults. Faults comprising the Walker Lane define a broader and more diffuse pattern than the San Andreas system. Laboratory studies show that strike-slip fault systems are characterized by a zone of separate and distinct fault segments during initial stages of development that ultimately coalesce to take up displacement along a principal and throughgoing fault (e.g. Wilcox et al., 1973). Prior field observations have also shown that individual strike-slip faults show a simplification of fault trace with the accumulation of slip (Stirling et al., 1996; Wesnousky, 1988). The preceding review indicates the Walker Lane and Eastern California Shear Zone have taken up significantly less of the Pacific-North American plate motion than has the San Andreas system. I suggest here that the more complex, diffuse, and discontinuous nature of the fault systems defining Walker Lane and Eastern California Shear Zone is in large part due to differences in cumulative slip registered across the zones. Another factor likely playing a role in the greater complexity of the Walker Lane fault system is the attendant component of extension. The pattern of faulting observed to the west in the Basin and Range suggests a tendency for continental extension to diffuse over broad areas. The component of extension transverse to the Walker Lane may thus work against the coalescence and simplification of strike-slip deformation with continued offset.

The small component of motion perpendicular to the main strike-slip faults of the San Andreas and Walker Lane is taken up on subparallel dip-slip faults. The phenomenon was first recognized by Fitch (1972) along major subduction zones and has been discussed in detail along the San Andreas and western Basin and Range (Wesnousky and Jones, 1994). In this case, the components of slip transverse to the main trend of strike-slip structures is taken up by thrust faulting along the San Andreas and normal faulting within the Walker Lane (Fig. 4). An example of this behavior along the San Andreas system is the occurrence of the 1983 M6.5 Coalinga thrust and associated folds that strike parallel to the adjacent central San Andreas fault (Jones and Wesnousky, 1992). In like manner, the strike-slip trace of the 1872 M7.6 Owens Valley earthquake runs parallel to the adjacent Sierra Nevada rangefront normal fault (Wesnousky and Jones, 1994). Hence, the partitioning of slip in this manner is shared by both fault systems.

The San Andreas fault along the Mojave desert in southern California strikes more westerly than sections to the north and south that more closely parallel the Pacific– North America plate motion vector (Figs. 1 and 5). A large right-step in the traces of major strike-slip faults of the Walker Lane occurs between the Gabbs Valley Range and White Mountains (Fig. 5). The northwest-trending strikeslip faults strike subparallel to the relative motion vector between the Sierra Nevada and Central Basin and Range. Though the sense of slip or bend differs in each area, the geometries require that the northwest-directed shear in each region be taken up by structures oblique to the main trend of each fault system. Prominent to both regions are easttrending left-lateral strike-slip faults. Crustal blocks within southern California bounded by east-trending left-lateral faults have undergone 35 to $>60^{\circ}$ of clockwise rotation since the Miocene inception of the San Andreas fault system (Luyendyk et al., 1980), and the rotation remains active today (Jackson and Molnar, 1990; Luyendyk, 1991). Structural and physiographic observation indicates that the blocks bounded by east-striking left-lateral faults within the Walker Lane step are similarly undergoing clockwise rotation (Fig. 5); (Wesnousky, 2005). The accommodation of right-lateral shear by clockwise vertical axis rotation of crustal blocks where faults step or bend is a shared feature of these zones of transtensional and transpressional strike-slip, as is the development of structural basins resulting from those rotations (e.g. see Luyendyk, 1991; Cashman and Fontaine, 2000; Wesnousky, 2005). A large amount of the block rotation and basin development along the San Andreas occurred in early to middle Miocene when the San Andreas is considered to have been a transtensional fault system (Luyendyk, 1991), like the Walker Lane is today. The Walker Lane fault pattern within the area of Fig. 5 may be analogous to an earlier stage in the structural development of the San Andreas when the system was transtensional and before sufficient slip accumulated to yield the now throughgoing San Andreas fault.

5. Conclusion

Right-lateral transform motion due to Pacific–North America relative plate motion is taken up in majority along the San Andreas and Walker Lane fault systems. Cumulative lateral displacement on active strands of the San Andreas system is 3–4 or more times greater than recorded

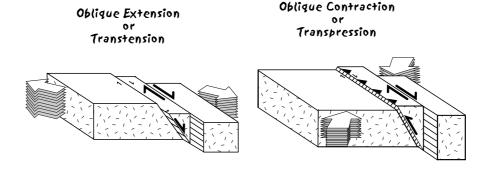


Fig. 4. The oblique component of displacement along the transtensional and transpressional strike-slip systems of the Walker Lane and San Andreas, respectively, is commonly taken up locally on normal and oblique dip-slip faults which trend parallel to the main zones of shear.

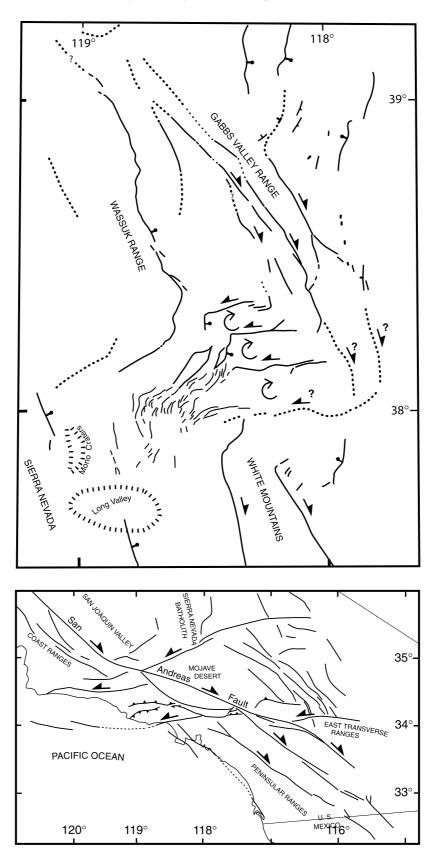


Fig. 5. Distribution of fault traces along sections of the central Walker Lane (upper) and southern San Andreas (lower) fault systems. Each region displays eaststriking left-slip faults and clockwise crustal rotations. The pattern of faulting within the Central Walker Lane may be analogous to an earlier stage of development of the San Andreas system prior to accumulation of sufficient slip to produce a throughgoing San Andreas fault. Half-arrows show sense of lateral slip and curled arrows sense of vertical crustal rotations.

on faults of the Walker Lane system. Additionally, the Walker Lane fault system is transtensional and the San Andreas fault system is transpressional. The lower cumulative slip and component of extension across the Walker Lane is manifested in a fault system that is more complex and discontinuous than defined by the San Andreas system. With respect to the contrasting amounts of cumulative slip, the San Andreas may be viewed as a more structurally mature strike-slip fault system. Despite the difference in fault patterns, the systems also share similar behaviors. Regions of fault bends and steps are characterized by eaststriking left-slip faults bounding crustal blocks that have undergone clockwise rotation to produce structural basins. The oblique component of slip along each is also locally partitioned between subparallel strike-slip and dip-slip faults.

Acknowledgements

I thank Jim Dolan, David Ferrill, and Bruce Luyendyk for constructive comments. Thanks also to Kelvin Berryman, Mark Stirling, and Terry Webb for hosting me at IGNS in New Zealand during the final stages of manuscript preparation. This material is based upon work supported by the National Science Foundation under Grant EAR-0001006. Center for Neotectonic Studies Contribution No. 44.

References

- Atwater, T., 1970. Implications of plate tectonics for the Cenozoic tectonic evolution of western North America. Geological Society of America Bulletin 81, 3513–3535.
- Atwater, T., 1989. Plate tectonic history of the northeast Pacific and western North America. In: Winterer, E.L., Husson, D.M., Decker, R.W. (Eds.), The Eastern Pacific Ocean and Hawaii Geological Society of America. The Geology of North America, Boulder, CO, pp. 21–72.
- Barrows, A.G., 1974. A review of the geology and earthquake history of the Newport–Inglewood structural zone, southern California. California Division of Mines and Geology Special Report 114, 1–115.
- Bartley, J.M., Glazner, A.F., Coleman, D.S., Kylander-Clark, R.C., Friederich, A.M. Large dextral offset across Owens Valley, California, and its possible relation to tectonic uproofing of the southern Sierra Nevada. Geological Society of America Special Paper, submitted for publication.
- Beanland, S., Clark, M., 1994. The Owens Valley fault zone, eastern California, and surface rupture associated with the 1872 earthquake. United States Geological Survey Bulletin 1982 1872, 1–29.
- Beck Jr., M.E., 1986. Model for late Mesozoic–early Tertiary tectonics of coastal California and western Mexico and speculations on the origin of the San Andreas fault. Tectonics 5, 49–64.
- Bennett, R.A., Wernicke, B.P., Niemi, N.A., Friederich, A.M., Davis, J.L., 2003. Contemporary strain rates in the northern Basin and Range province from GPS data. Tectonics 22 (0278-7407/03/C001355), 3-1–3-31.
- Billingsley, P., Locke, A., 1941. Structure of ore districts in the continental framework. Transactions of American Institute of Mining and Metallurgical Engineers 144, 9–59.

- Bonham, H.F., 1969. Geology and Mineral Depostis of Washoe and Storey Counties, Nevada. Nevada Bureau of Mines and Geology Bulletin 70, 1–140.
- Burchfiel, B.C., Hodges, K.V., Royden, L.H., 1987. Geology of the Panamint Valley–Saline Valley pull apart system, California: palinspastic evidence for low angle geometry of a Neogene range-bounding fault. Journal of Geophysical Research 92, 10422–10426.
- Carr, W.J., 1984. Regional structural setting of Yucca Mountain, southwestern Nevada, and Late Cenozoic rates of tectonic activity in part of the southwestern Great Basin, Nevada and California. US Geological Survey Open File Report, 84-854, 109pp.
- Cashman, P.H., Fontaine, S.A., 2000. Strain partitioning in the northern Walker Lane, western Nevada and northeastern California. Tectonophysics 326, 111–130.
- DeMets, C., Dixon, T.H., 1999. New kinematic models for Pacific-North America motion from 3 Ma to present, I: evidence for steady motion and biases in the NUVEL-1A model. Geophysical Research Letters 26, 1921–1924.
- dePolo, C.M., 1993. Contemporary tectonics, seismicity, and potential earthquake sources in the White Mountains seismic gap, west-central Nevada and east-central California, USA. Tectonophysics 225, 271–299.
- Dillon, J.T., Ehlig, P.L., 1993. Displacement on the southern San Andreas fault. In: Powell, R.E., Weldon, R.J.I., Matti, J.C. (Eds.), The San Andreas Fault System: Displacement, Palinspastic Reconstruction, and Geologic Evolution Memoir, 178. Geological Society of America, Boulder, CO, pp. 199–216.
- Dixon, T.H., Robaudo, S., Lee, J., Reheis, M.C., 1995. Constraints on present-day Basin and Range deformation from space geodesy. Tectonics 14 (4), 755–772.
- Dixon, T.H., Miller, M., Farina, F., Wang, H., Johnson, D., 2000. Presentday motion of the Sierra Nevada block and some tectonic implications for the Basin and Range Province, North America Cordillera. Tectonics 1, 19–24.
- Dokka, R.K., 1983. Displacements on late Cenozoic strike-slip faults of the central Mojave Desert, California. Geology 11, 305–308.
- Dokka, R.K., Travis, C.J., 1990a. Late Cenozoic strike-slip faulting in the Mojave Desert, California. Tectonics 9, 311–340.
- Dokka, R.K., Travis, C.J., 1990b. Role of the eastern California shear zone in accommodating Pacific–North American plate motion. Geophysical Research Letters 17 (9), 1323–1326.
- Ekren, E.B., Byers Jr., F.M., 1984. The Gabbs Valley Range—a wellexposed segment of the Walker Lane in west-central Nevada. In: Lintz, J. (Ed.), Geological Society of America, Guidebook, Annual Meeting Western Geologic Excursions, Reno, Nevada, 4, pp. 203–215.
- Ekren, E.B., Byers Jr., F.M., Hardyman, R.F., Marvin, R.F., Silberman, M.L., 1980. Stratigraphy, preliminary petrology, and some structural features of Tertiary volcanic rocks in the Gabbs Valley and Gillis Ranges. US Geological Survey Bulletin 1464, 1–54.
- Faulds, J.E., Henry, C.D., Hinz, N.H., 2003. Kinematics and cumulative displacement across the northern Walker Lane, an incipient transform fault, northwest Nevada and northeast California. Geological Society of America Abstracts with Programs 35 (6), 305.
- Ferguson, H.G., Muller, S.W., 1949. Structural Geology of the Hawthorne and Tonopah quadrangles, Nevada. US Geological Survey Professional Paper 216, 55pp.
- Fitch, T.J., 1972. Plate convergence, transcurrent faults and internal deformation adjacent to southeast Asia and the western Pacific. Journal of Geophysical Research 77, 4432–4460.
- Garfunkel, Z., 1973. History of the San Andreas fault as a plate boundary. Geological Society of America Bulletin 84, 2035–2042.
- Gianella, V.P., Callaghan, E., 1934. The earthquake of December 20, 1932, at Cedar Mountain, Nevada and its bearing on the genesis of Basin and Range structure. Journal of Geology 47, 1–22.
- Howell, D.G., 1976. A model to accommodate 1000 kilometres of rightslip, Neogene displacement in the southern California area. In:

Howell, D.G. (Ed.), Aspects of the Geologic History of the California Continental Borderland Pacific Section, vol. 24. American Association of Petroleum Geologists Miscellaneous Publication, pp. 530–540.

- Jackson, J., Molnar, P., 1990. Active faulting and block rotations in the western Transverse Ranges, California. Journal of Geophysical Research 95, 22073–22087.
- James, E.W., Kimbrough, D.L., Mattinson, J.M., 1993. Evaluation of displacements of pre-Tertiary rocks on the northern San Andreas fault using U–Pb zircon dating, initial SR, and common Pb isotopic ratios. In: Powell, R.E., Weldon, R.J.I., Matti, J.C. (Eds.), The San Andreas Fault System: Displacement, Palinspastic Reconstruction, and Geologic Evolution Geological Society of America Memoir, Boulder, CO, vol. 178, pp. 257–271.
- Jones, C.H., Wesnousky, S.G., 1992. Variation in strength and slip rate along the San Andreas fault system. Science 256, 83–86.
- Kintzer, F.C., Brooks, J.C., Cummings, J.C., 1977. An offset Miocene shoreline: implications fo Calaveras fault movement. Geological Society of America Abstracts with Programs 9, 65.
- Kylander-Clark, R.C., Coleman, D.S., Glazner, A.F. Bartley, J.M. Evidence for 65 km of dextral slip across Owens Valley, California. Geological Society of American Bulletin, in press.
- Lamar, D.L., 1961. Structural evolution of the Northern Margin of the Los Angeles Basin. Unpublished PhD thesis, University of California.
- Lamar, D.L., Rockwell, T.K., 1986. An overview of the tectonics of the Elsinore fault zone. In: Ehlig, P. (Ed.), Neotectonics and Faulting in Southern California. Cordilleran Section Field Guide. Geological Society of America, Los Angeles, pp. 149–158.
- Locke, A., Billingsley, P., Mayo, E.B., 1940. Sierra Nevada tectonic patterns. Geological Society of America Bulletin 51, 513–540.
- Luyendyk, B.P., 1991. A model for Neogene crustal rotations, transtension, and transpression in southern California. Geological Society of American Bulletin 103, 1528–1536.
- Luyendyk, B.P., Kamerling, M.J., Terres, R., 1980. Geometric model for Neogene crustal rotations in southern California. Geological Society of America Bulletin 91, 211–217.
- McKee, E.H., 1968. Age and rate of movement of the northern part of the Death Valley–Furnace Creek fault zone, California. Geological Society of America Bulletin 79, 509–512.
- Minster, J.B., Jordan, T.H., 1987. Vector constraints on Western US deformation from space geodesy, neotectonics, and plate motions. Journal of Geophysical Research 92, 4798–4804.
- Moore, J.G., Hopson, C.A., 1961. The Independence Dike swarm in Eastern California. American Journal of Science 259, 241–259.
- Mueller, K.J., 1984. Neotectonics, alluvial history, and soil chronology of the southwestern margin of the Sierra de los Cucapas, Baja California Norte. Unpublished MS thesis, San Diego State University.
- Nielsen, R.L., 1965. Right-lateral strike-slip faulting in the Walker Lane, west-central Nevada. Geological Society of America Bulletin 76, 1301–1308.
- Oldow, J.S., Kohler, G., Donelick, R.A., 1994. Late Cenozoic extensional transfer in the Walker Lane strike-slip belt, Nevada. Geology 22, 637–640.
- Powell, R.E., Weldon, R.J.I., Matti, J.C., 1993. The San Andreas Fault

System: Displacement, Palinspastic Reconstruction, and Geologic Evolution Memoir, vol. 178. Geological Society of America, Boulder, CO, pp. 1–332.

- Reheis, M.C., Sawyer, T.L., 1997. Late Cenozoic history and slip rates of the Fish Lake Valley, Emigrant Peak, and Deep Springs fault zone, Nevada and California. Geological Society of America Bulletin 109, 280–299.
- Rogers, D.K., 1975. The Carson Lineament-Its influence on recent leftlateral faulting near Carson City, Nevada. Geological Society of America Abstracts with Programs 7, 1250.
- Ross, D.C., 1962. Correlation of granitic plutons across faulted Owens Valley, California. US Geological Survey Professional Paper 450, D86– D88.
- Sage, O.G., 1973. Paleocene geography of the Los Angeles region Proceedings of conference on tectonic problems of San Andreas fault system XIII. Stanford University Press, Palo Alto, pp. 348–357.
- Sauber, J., Thatcher, W., Solomon, S.C., 1986. Geodetic measurements of deformation in the central Mojave Desert, California. Journal of Geophysical Research 91, 12661–12674.
- Sharp, R.V., 1967. San Jacinto fault in the peninsular ranges of southern California. Geological Society of America Bulletin 78, 705–730.
- Stewart, J.H., 1980. Geology of Nevada. Nevada Bureau of Mines and Geology Special Publication 4, 1–136.
- Stewart, J.H., 1988. Tectonics of the Walker Lane Belt, western Great Basin Mesozoic and Cenozoic deformation in a zone of shear. In: Ernst, W.G. (Ed.), Metamorphism and Crustal Evolution of the Western US, Ruby Volume VII. Prentice Hall, Englewood Cliffs, NJ, pp. 685–713.
- Stirling, M.W., Wesnousky, S.G., Shimazaki, K., 1996. Fault trace complexity, cumulative slip, and the shape of the magnitude-frequency distribution for strike-slip faults: a global survey. Geophysical Journal International 124, 833–868.
- Stock, J., Molnar, P., 1988. Uncertainties and implications of the Late Cretaceous and Tertiary position of North America relative to the Farallon, Kuyla, and Pacific plates. Tectonics 7, 1339–1384.
- Thatcher, W., Foulger, G.R., Julian, B.R., Svarc, J.L., Quilty, E., Bawden, G.W., 1999. Present-day deformation across the Basin and Range province, western United States. Science 283, 1714–1717.
- Unruh, J., Humphrey, J., Barron, A., 2003. Transtensional model for the Sierra Nevada frontal fault system, eastern California. Geology 31, 327–330.
- Weber Jr., F.H., 1977. Seismic hazards related to geologic factors, Elsinore and Chino fault zones, northwestern Riverside county, California. California Division of Mines and Geology Open File Report 77-4, 1–96.
- Wesnousky, S.G., 1988. Seismological and structural evolution of strikeslip faults. Nature 335, 340–343.
- Wesnousky, S.G., 2005. Active Faulting in the Walker Lane. Tectonics, 24, doi:10.1029/2004TC001645, in press.
- Wesnousky, S.G., Jones, C.H., 1994. Oblique slip, slip partitioning, spatial and temporal changes in the regional stress field, and the relative strength of active faults in the Basin and Range, western United States. Geology 22, 1031–1034.
- Wilcox, R.E., Harding, T.P., Seely, D.R., 1973. Basic wrench tectonics. American Association of Petroleum Geologists Bulletin 57 (1), 74–96.